


NOACA - WHO WE ARE



"NOACA will STRENGTHEN regional cohesion, PRESERVE existing infrastructure, and BUILD a sustainable multimodal transportation system to SUPPORT economic development and ENHANCE quality of life in Northeast Ohio"





- Creates strategic plan for transportation safety in the NOACA region
- Goals are to reduce fatal and serious injury crashes for all modes
- Developed using crash data from fivecounty region
- 6 "E's" Approach
- Identified emphasis areas, performance measures, strategies and actions



https://www.noaca.org/regional-planning/transportation-planning/regional-safetyprogram/transportation-safety-action-plan

 \bullet

Fatalities and Serious Injuries by Maintenance Responsibility, Local vs. State						
Emphasis Area	Total of Fatalities and Serious Injuries	Local vs. State Roads		Types of Local Roads		
		Local	State	Municipal	County	Township
Intersection	2,337	83%	17%	78%	5%	1%
Roadway Departure	2,026	63%	37%	48%	11%	4%
Younger Driver	1,993	71%	29%	62%	7%	2%
Speed	1,470	71%	29%	62%	7%	3%
Impaired Driving	1,185	71%	29%	59%	8%	4%
Older Driver	1,102	72%	28%	63%	7%	2%
Motorcycle	761	71%	29%	58%	9%	4%
Pedestrian	553	92%	8%	89%	2%	1%
Distracted Driving	452	74%	26%	65%	7%	2%
Bicycle	207	97%	3%	88%	7%	1%

Note: Table reflects crash data in NOACA region for calendar years 2013 through 2017.



How can we:

... affect change on locally owned roadways?

- ... change behaviors that lead to crashes?
- ... improve safety, equity and quality of life?

Street Supplies use, Euclid Lakeshore Better Block, 2018

Walk audit, Warrensville Heights STP, 2019


Lorain City Schools Walk to School Day, 2018

THE INTERSECTION OF TRANSPORTATION AND HEALTH

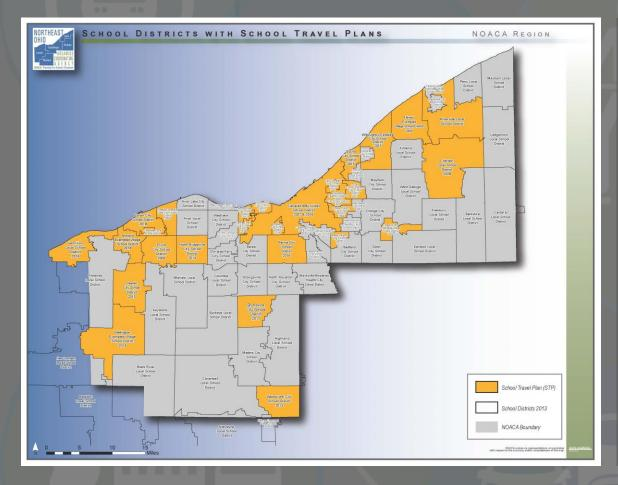
Health

Transportation

- Safety
- Injury Prevention
- Planning
- Development
 - Policy




NOACA SRTS ASSISTANCE PROGRAM




Nexus between transportation, safety, education, health & equity

- Plan framework is based on the 6 E's of Safety
- Goal to increase safety for students and families walking and biking to school, which support physical activity and healthy lifestyles
- Environmental justice areas, ODE school report card data, attendance indicators and crash data considered
- Supports SAVE Plan through Pedestrian, Bicycle, Intersection and Young Driver Emphasis Areas



SCHOOL TRAVEL PLAN DEVELOPMENT







- Serve on development team
- Proximity and crash data maps
 - **Priority corridor identification**
 - Walk and bike audits
 - Public input facilitation
 - Assist with traffic pattern identification
 - School siting integration



SCHOOL TRAVEL PLAN IMPLEMENTATION

•





Schoolpool is a free, secure service that connects families who want to share the school commute. Link up with other parents to get students to school safely – whether walking, biking or driving.

WHY SCHOOLPOOL

- Save time and money by sharing rides and walks.
 Reduce traffic congestion and emissions near schools.
 Improve air quality which can affect asthma rates.
- Improve air quality which can affect asthma rates
 Improve attendance and reduce tardiness.
- Create connections with other families and make new friend




SRTS Funding application letters of support
GIS/Mapping assistance
Student Proximity data
Pedestrian and Cyclist Crash Data
Infrastructure Location
Workshops and training
Schoolpool Program
Street Supplies Program
NEO SRTS Forum participation

Walk Audit Workshop, School Travel Plan Development workshop, GIS map assistance, Schoolpool flyer

CHILD INJURY PREVENTION ASSISTANCE

University Hospital - Child Injury Prevention Program (CIPP)



- Ohio Department of Health, Office of Health Improvement and Wellness, Violence and Injury Prevention Program (ODH/OHIW/VIPP)
- University Hospital one of 6 awarded statewide
- Funding renewable for five years (2018 to 2023)
- NOACA serving as a partner and collaborator on project through planning and implementation support, leader engagement, committee participation
- SAVE Plan Emphasis area supported: Bicycle, Pedestrian, Young Driver and Intersection




POLICY, SYSTEM AND ENVIRONMENTAL CHANGE (PSEC) ACTIONS

- Facilitating the adoption of **Complete Streets** within the community
- Facilitating a comprehensive Safe Routes to School Program at a local school
- Partnering with local businesses to provide helmets, bicycle helmet fitting and HEADS up concussion to local schools in high-risk areas
- Facilitate the implementation of policy at local high schools requiring viewing of the ODH GDL module and GDL educational materials included as a requirement for receiving parking passes

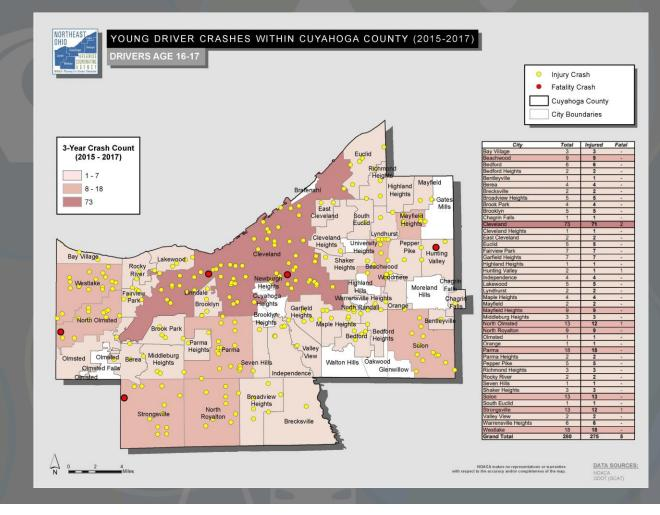


IDENTIFYING HIGH NEED AREAS FOR YOUTH BICYCLE EDUCATION FSI Crashes In Cuyahoga County Involving Bicyclists And Pedestrians Ages 18 Or Younger





IDENTIFYING HIGH NEED AREAS FOR TEEN DRIVER EDUCATION FSI And Visible Injury Crashes Involving Drivers Ages 16 Or 17





WANT TO LEARN MORE?

Attend sessions at the SRTS National Conference!

Accomplishing Active Transportation, Safety and Air Quality Goals through Regional SRTS Assistance Wednesday, November 13, 2:15-3:30pm, Esplanade 1

How Technology Helps Data Collection and Analysis for SRTS Programs Thursday, November 14, 10:30-11:45am, Esplanade 2



