







SRTS National Partnership Webinar January 10, 2013

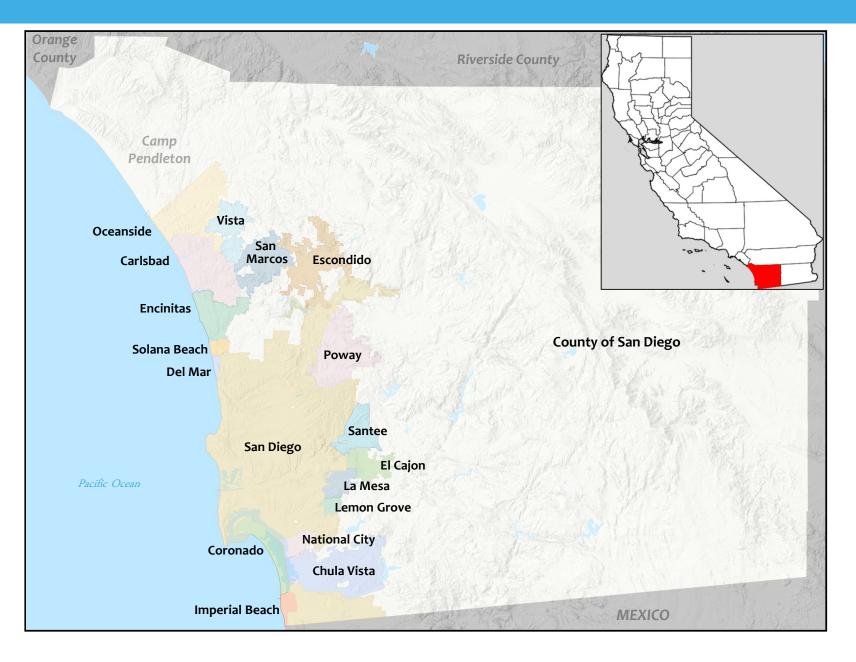
San Diego Regional Safe Routes to School Strategic Plan

Bridget Enderle, Associate Regional Planner, SANDAG





The San Diego Region



San Diego Association of Governments

- Forum for regional decision-making
- Regional planning and research agency
 - Growth, transportation, environmental, housing, open space, energy, public safety, binational collaboration
- Plans, engineers and constructs transportation projects
- Provides tools and incentives







Call for a Regional SRTS Strategy

- Active Transportation
- Complete Streets
- Smart Growth

- Sustainable
 Communities Strategy
- Transportation Demand Management









County of San Diego HHSA Healthy Works

\$16.1 million Communities Putting Prevention to Work (CPPW) grant for obesity prevention

Focused on policy, systems and environmental change

Funded 15 Interventions addressing:

- Physical activity through built environment strategies
- Healthy nutrition through the availability of fresh produce
- Nutrition and physical activity in schools

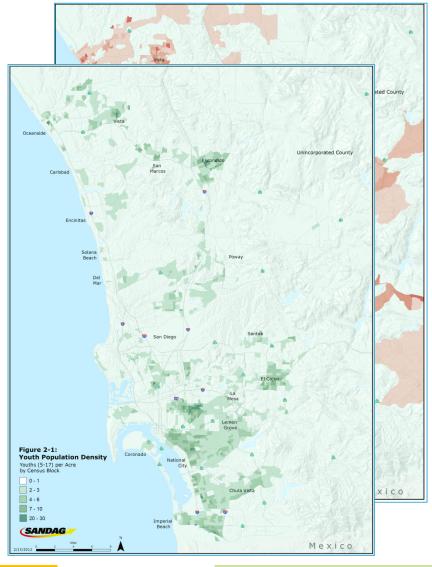






Purpose of the Regional SRTS Plan

- Encourage local programs and projects
- Regional coordination
- Strategic approach to identifying needs and prioritizing investments









Regional SRTS Plan

- 1. Introduction
- Existing issues and opportunities
- 3. Existing SRTS efforts
- 4. A regional strategy












Existing Issues & Opportunities

- Physical activity & health
- Traffic safety & personal security
- Transportation costs
- Complete streets & smart growth
- Transportation demand management, air quality & GHG emissions

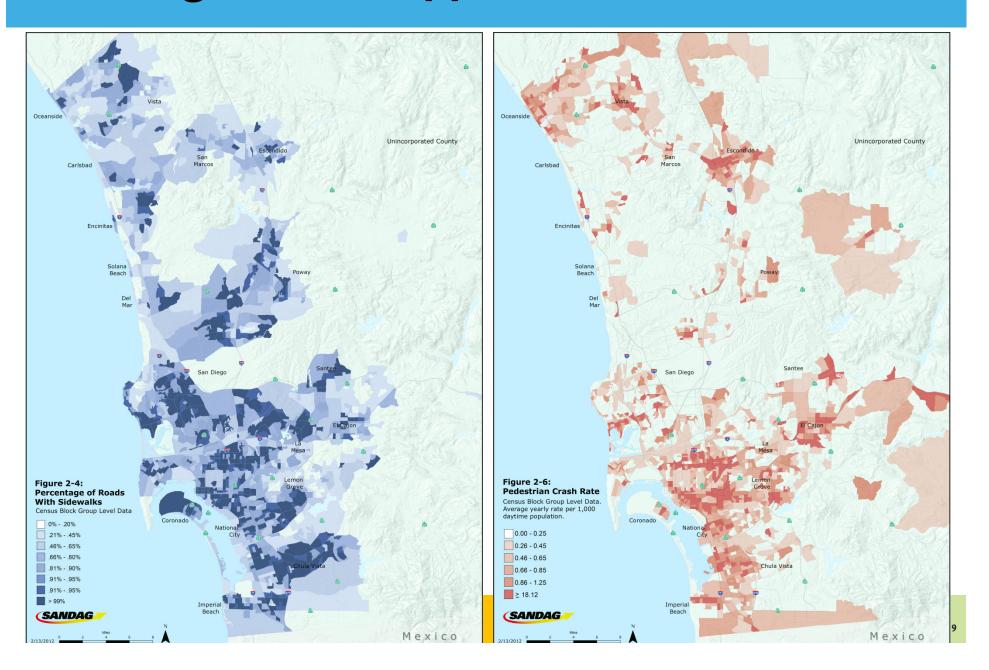








Existing Issues & Opportunities



Existing Safe Routes to School Efforts



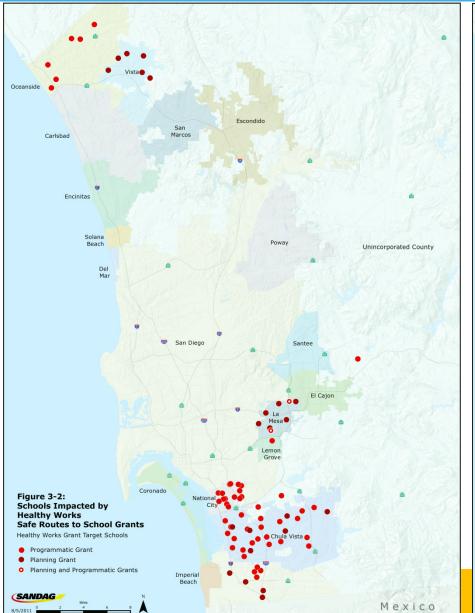
- Safe Routes to School funded projects
- Programs
- Supportive policies

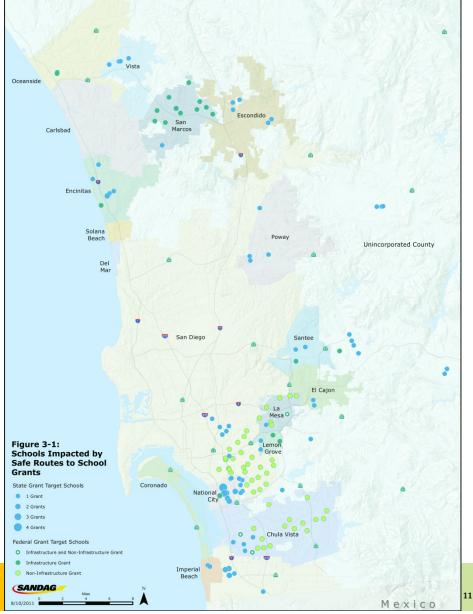






Existing Safe Routes to School Efforts





Plan Recommendations

Components of the Strategy









Collaboration and Coordination

- Regional coordination
- Regional SRTS Coalition











Regional SRTS Coalition

Partners:

- Local jurisdictions
- Community-based/non-profit organizations
- TARC and Caltrans
- School districts
- PTA/parent volunteers
- HHSA/public health agencies
- SANDAG













Regional Planning and Evaluation

- Data collection and evaluation program
- Smart growth and complete streets integration

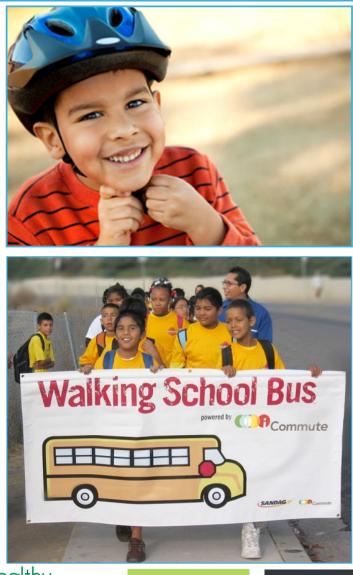
Safe Routes to School Students Arrival and Departure Tally Sheet	
+ CAPITAL LETTERS ONLY - BLUE OR BLACK INK ONLY +	
Parent Survey About Walking and Biking to School	
Dear Parent or Caregiver, Your child's school wants to learn your thoughts about children walking and biking to school. This survey will take about 5 - 10 minutes to complete. We ask that each family complete only one survey per school your children attend. If more than one child from a school brings a survey home, please fill out the survey for the child with the next birthday from today's date. After you have completed this survey, send it back to the school with your child or give it to the teacher. Your responses will be kept confidential and neither your name nor your child's name will be associated with any results. Thank you for participating in this survey!	
the point of participating in this survey:	
1. What is the grade of the child who brought home this su	rvey? Grade (PK,K,1,2,3)
2. Is the child who brought home this survey male or female?	
ver.	
3. How many children do you have in Kindergarten through 8 th grade?	
4. What is the street intersection nearest your home? (Provid	and I I I I I I I I I I I I I I I I I I I
	board
Place a clear 'X' inside box. If you make a mistake, fill the entire box, and then mark the correct box. 5. How far does your child live from school?	
Less than ¼ mile 1/2 mile up to 1 mile More than 2 miles	
1 mile up to ½ mile 1 mile up to 2 miles Don't know	
Place a clear 'X' inside box. If you make a mistake, fill the entire box, and then mark the correct box.	
6. On most days, how does your child arrive and leave for school? (Select one choice per column, mark box with X)	
Arrive at school Walk	Leave from school Walk
	Bike
School Bus	School Bus
Family vehicle (only children in your family)	Family vehicle (only children in your family)
Carpool (Children from other families)	Carpool (Children from other families)
Transit (city bus, subway, etc.)	Transit (city bus, subway, etc.)
Other (skateboard, scooter, inline skates, etc.)	Other (skateboard, scooter, inline skates, etc.)
+ Place a clear 'X' inside box. If you make a mistake, fill the entire box, and then mark the correct box + 7. How long does it normally take your child to get to/from school? (Select one choice per column, mark box with X) +	
Travel time to school	Travel time from school
Less than 5 minutes	Less than 5 minutes
5 – 10 minutes	5 – 10 minutes
11 – 20 minutes	11 – 20 minutes
More than 20 minutes	More than 20 minutes
Don't know / Not sure	Don't know / Not sure
+	+







Education and Encouragement



- Promotional campaigns
- Education
- Web enhancements and tools







Technical Assistance

- Planning workshops
- Seminars and trainings
- Professional planning services









Next Steps

- Needs analysis and prioritization framework
- Funding strategy
- Active Transportation
 Early Action Program











Thank You!

Bridget Enderle

Associate Regional Planner, SANDAG (619) 595-5612 Bridget.Enderle@sandag.org

Links:

<u>www.sandag.org/srts</u> <u>www.icommutesd.com/Schoolpool.aspx</u>





